

QUARTERLY NOISE REPORT SECOND QUARTER 2023

MOT MARYLAND DEPARTMENT OF TRANSPORTATION.

MARYLAND AVIATION ADMINISTRATION

ABOUT MAA



Overview
Definitions
About MAA
Airport Operations
Jet Operations and Nighttime Activity
Most Frequent Aircraft Operations at BWI Marshall
Runway Use
Flight Corridors – Jet Arrivals
Flight Corridors – Jet Departures
Observance of Noise Abatement Procedures
Noise Monitoring Program1
Residential Portable Noise Monitoring1
Airport Noise Zone1
Outreach and Community Involvement1
Airport Noise Complaints1
Community Enhancement Grant Program1
Outreach and Community Involvement1
DC Metroplex BWI Community Roundtable1
WebTrak

Overview This report provides a review of the aviation noise program for the 2nd Quarter of 2023 (April 1 to June 30). Included in this report is information on jet aircraft operations, observance rates for noise abatement procedures, complaints received about aircraft noise, and community outreach efforts by the Maryland Aviation Administration (MAA). The table below displays various measurements for 2023 in comparison to the 2nd Quarter of 2022.

Measurement	2 nd Quarter (2022)	2 nd Quarter (2023)
Average Daily Jet Operations	566	630
Average Daily Night-time Operations	113	121
Complaints to Noise Office	123,133	66,342
West Flow Operations	65%	55%

Definitions

Maryland Aviation Administration (MAA): Operator of Baltimore/Washington International Thurgood Marshall Airport (BWI Marshall Airport).

Decibel (dBA): A unit of measurement of sound pressure adjusted for the human ear's response to particular frequencies.

Day-Night Average Sound Level (DNL or Ldn): A descriptor of 24-hour noise (midnight to midnight) that adds a ten-decibel (dB) nighttime penalty to noise events which occur between the hours of 10 p.m. and 7 a.m to account for the intrusive nature of noise at night. This metric is required by FAA and COMAR.

Airport Noise Zone (ANZ): An area of land surrounding the airport within which noise levels are equal to or greater than DNL 65 dBA.

Code of Maryland Regulations (COMAR): Requires MAA to control development in areas where noise levels are DNL 65 dBA or more.





ABOUT MAA

MAA Noise Section Mission Statement

The Noise Section of the Office of Environmental Compliance and Sustainability is committed to monitoring aircraft operations and airport related noise levels in the communities surrounding BWI Marshall and Martin State Airports, and is dedicated to helping stakeholders understand the facts, science and regulations associated with airport noise in a transparent, clear and accessible way to those we serve.

Website: https://www.marylandaviation.com

Noise complaints may be submitted at this website, via phone at (410) 859-7021, via WebTrak interface, via email to <u>maanoiseabatement@bwiairport.com</u>, via Airnoise.io, or via mail.







Frequently Asked Questions

MAA has developed a list of frequently asked questions regarding aircraft noise topics. The full list can be accessed at:

https://marylandaviation.com/environmental/environmental-compliancesustainability/acronyms-faqs-more/

Can MAA change flight paths?

No. The FAA controls and regulates the airspace. Any changes in departure or arrival paths must be approved and implemented by the FAA.

Who instructs aircraft where to fly?

The FAA is the sole organization in the United States responsible for the movement of aircraft both on the ground and in the air.

Will filing a complaint bring about an immediate change to flight paths?

Filing a complaint will not bring about an individual's desired change, rather it provides a means for the Airport to gather information, report, and disseminate the information to the FAA, airlines, public, and local representatives.

Why was I awoken last night by aircraft noise?

BWI Marshall Airport operates 24 hours per day, 365 days per year. There is no nighttime curfew at the airport.

Can MAA restrict where aircraft fly and when?

No.

Quarterly Noise Report Second Quarter 2023

+ Airport Operations

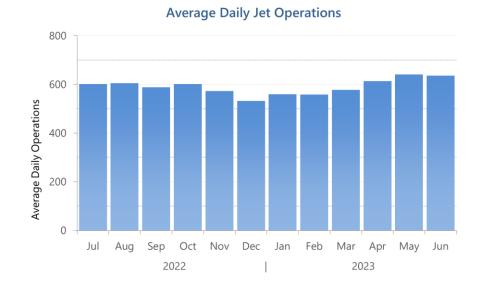
This section presents information on the level of operational activity at BWI Marshall Airport, including air traffic levels by jet aircraft, runway use, and flight corridors.

Je

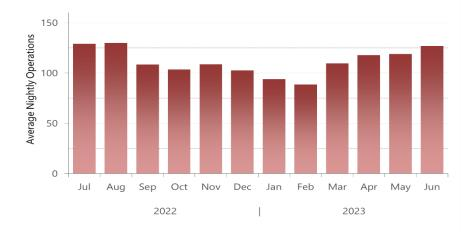
Jet Operations and Nighttime Activity

The first figure shows the average number of daily jet flights at BWI Marshall, including arrivals and departures by air carrier, business jet, and cargo jet aircraft. The figure also presents data for the preceding nine months, for a twelve-month total. The average daily number of jet operations during the Second Quarter of 2023 was 630.

The next figure presents nighttime air carrier, business jets and cargo jet operations. At BWI Marshall Airport, a nighttime operation is defined as an arrival flight or departure flight that occurs between the hours of 10 p.m. and 7 a.m. The average number of nighttime jet operations was 121 per night during the Second Quarter of 2023.



Average Nightly Passenger & Cargo Jet Operations



Quarterly Noise Report Second Quarter 2023





Most Frequent Aircraft Operations at BWI Marshall

The following table represents the top ten aircraft by type and operations count at BWI Marshall for the Second Quarter of 2023.



IMORE/WASHINGTON

Second Quarter 2023 Top Ten Aircraft Operations			
Aircraft Type	Operation Count		
Boeing 737-800	16,998		
Boeing 737-700	13,466		
Boeing 737-800 Max	9,270		
Airbus A320 Neo	2,201		
Airbus 320	1,825		
Airbus 319	1,439		
Boeing 757-200	1,375		
Boeing 767-300	1,306		
Boeing 737-900	1,254		
Airbus 321	1,141		

Quarterly Noise Report Second Quarter 2023

PAGE | 6

Runway Use

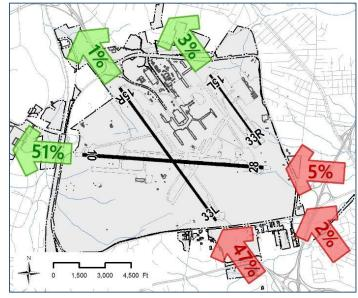
The MAA maintains a preferential runway use program to minimize the aircraft noise impact on neighboring communities. For noise abatement purposes, west flow (aircraft departures to the west) is preferred. Prevailing wind speed, direction and weather factors determine the direction of air traffic flow. Aircraft usually take off and land into the wind to meet safety and operational requirements. The figures to the right show jet runway use for the Second Quarter of 2023.

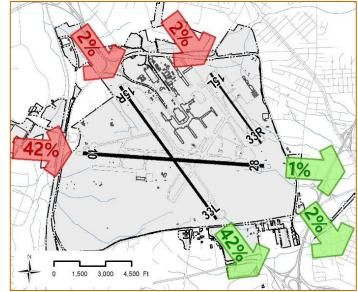
During west flow, all jet aircraft primarily depart (green arrows) from Runway 28 and arrive (red arrows) on Runway 33L, as shown in the top figure to the right. Historical trends result in annual average west flow of about 70%.

During east flow, all jet aircraft primarily depart (green arrows) from Runway 15R and arrive (red arrows) on Runway 10, as shown in the bottom figure to the right. Historical trends result in annual average east flow of about 30%.

West Flow Runway Use 55% in Second Quarter 2023 (Historical Annual Average of 70%)

East Flow Runway Use 45% in Second Quarter 2023 (Historical Annual Average of 30%)





Quarterly Noise Report Second Quarter 2023

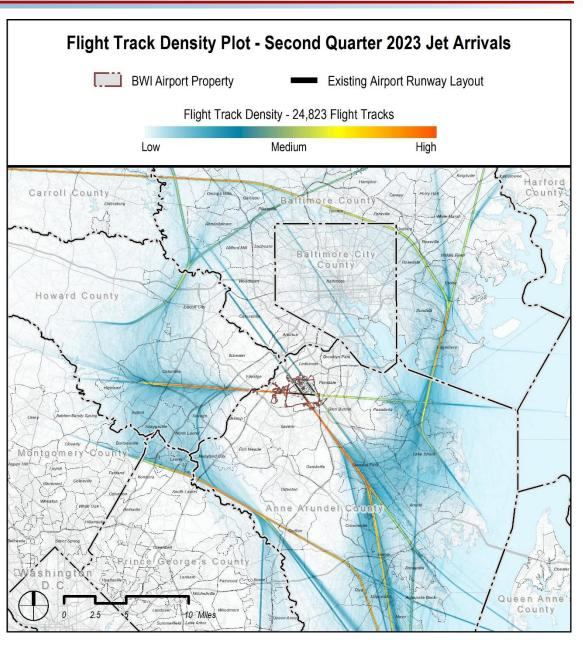


Flight Corridors – Jet Arrivals

The following figures depict the flight corridors at BWI Marshall Airport for jet arrivals and jet departures as derived from BWI Marshall Airport's Noise and Operations Monitoring System (NOMS).

The figure to the right shows jet arrivals during the Second Quarter of 2023.

This flight track density plot uses color gradations to depict the flight track geometry, dispersion, and relative frequency of overflights. The color ranges are assigned based on the relative density of aircraft operations. Orange shows the highest density of flights, fading to yellow and then blue as the density decreases.





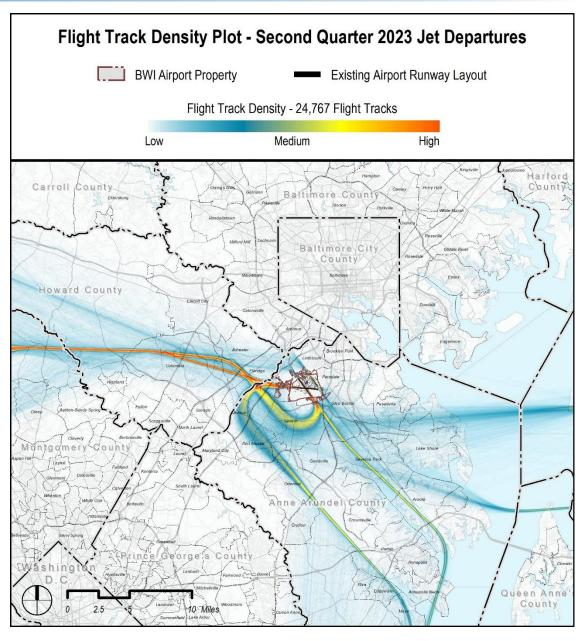




Flight Corridors – Jet Departures

The figure to the right shows jet departures during the Second Quarter of 2023.

This flight track density plot uses color gradations to depict the flight track geometry, dispersion, and relative frequency of overflights. The color ranges are assigned based on the relative density of aircraft operations. Orange shows the highest density of flights, fading to yellow and then blue as the density decreases.



Quarterly Noise Report Second Quarter 2023





Adherence to approved noise abatement measures is voluntary and subject to change based on weather, efficiency, and safety.

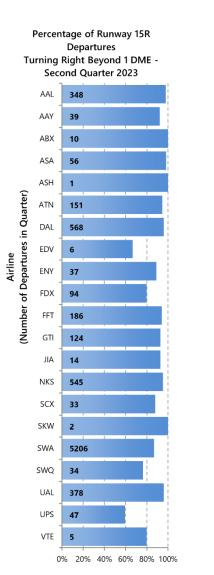
The graphs to the right show how the major carriers and cargo operators perform on the two noise abatement procedures of most interest to the local communities. These procedures are:

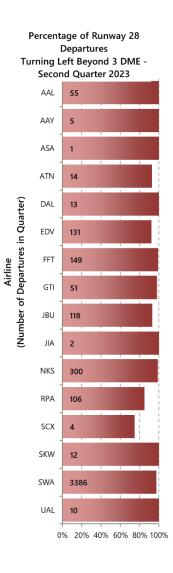
- 1. Runway 15R departures initiating their right turns at, but not prior to, 1 DME
- 2. Runway 28 departures initiating their turns at, but not prior to, 3 DME

The graphs show the percentage of flights for each airline which comply with each of the two procedures. Each bar also provides the number of operations by each airline subject to the noise abatement procedure. DME stands for Distance Measuring Equipment and is the measured slant range from the aircraft to the navigational aid located near the center of the Airport. One DME equals one nautical mile.

For the Second Quarter of 2023, 88% of departures turning right from Runway 15R initiated their turns beyond 1 DME.

For the Second Quarter of 2023, 97% of departures turning left from Runway 28 initiated their turns beyond 3 DME.





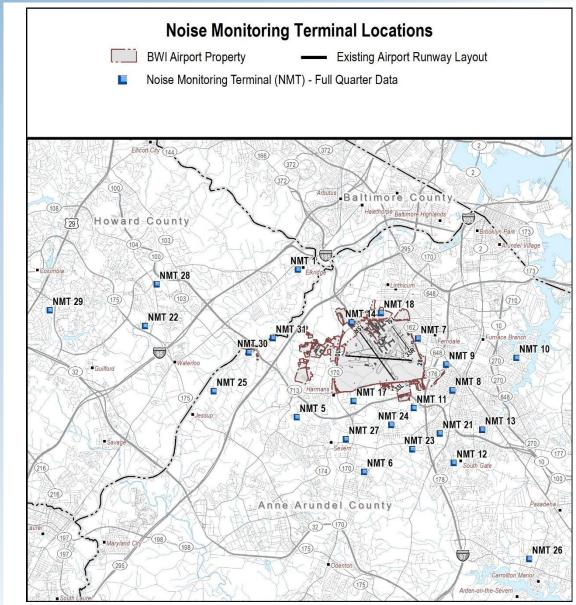
BALTIMORE/WASHINGTON IN TE R N A TI O N AL Aurgeod Marshall I R P O R T

NOISE MONITORING PROGRAM

Noise Monitoring Program

MAA has 24 permanent Noise Monitoring Terminals (NMTs) located within the communities surrounding BWI Marshall Airport.

The table on the following page provides the quarterly Aircraft, Community, and Total DNL values at each site. At some sites, community or environmental noise levels (street traffic and other neighborhood noises) exceed aircraft noise levels.



Quarterly Noise Report Second Quarter 2023



Second Quarter 2023 Aircraft, Community and Total DNL						
		Aircraft	Community	Total		
NMT#	Location	DNL (dBA)	DNL (dBA)	DNL (dBA)		
1	St. Augustine Church, Elkridge	44.5	58.0	58.2		
5	Hebron-Harman Elementary, Hanover	53.5	57.9	59.3		
6	Delmont United Methodist, Severn	55.7	57.0	59.4		
7	Wicklow Woods, Ferndale	54.7	60.6	61.5		
8	Richard H. Lee Elementary School, Glen Burnie	49.1	59.9	60.3		
9	Maryland National Guard Armory, Glen Burnie	57.2	62.6	63.7		
10	Margate Pumping Station, Glen Burnie	49.2	59.5	59.7		
11	Jones Rd., Queenstown	69.5	63.1	70.4		
12	Rippling Woods Elementary, Glen Burnie	62.2	59.7	64.1		
13	Woodside Elementary, Glen Burnie	49.3	63.3	63.4		
14	Runway 15R Approach	59.2	67.2	67.8		
17	Timber Ridge Rd., Hanover	41.0	58.7	58.8		
18	Runway 15L Approach	56.5	62.0	63.1		
21	Glen Burnie Park Elementary, Glen Burnie	61.3	60.8	64.0		
22	Lark Brown Road, Columbia	55.6	59.5	61.0		
23	Quarterfield Elementary, Severn	60.2	60.1	62.9		
24	Poplar Grove HOA, Elmhurst, Severn	56.9	59.9	61.5		
25	Belclare Court, Jessup	53.4	58.8	59.9		
26	Benfield Elementary, Severna Park	56.2	57.5	59.9		
27	Severn Elementary School	55.5	61.0	62.1		
28	Maryland School for the Deaf, Ellicott City	54.5	59.8	60.9		
29	MDOT Motor Vehicle Administration, Columbia	50.3	56.8	57.7		
30	Forest Ave, Hanover	64.2	63.7	66.9		
31	Race Road, Hanover	62.9	58.8	64.3		



Quarterly Noise Report Second Quarter 2023

RESIDENTIAL PORTABLE NOISE MONITORING

PAGE | 12

Residential Portable Noise Monitoring

Sustainability - Noise Section.

The portable noise monitoring program is conducted by the MAA's Office of Environmental Compliance and

The residential portable monitoring program measures noise levels in selected areas on a temporary basis (typically for a two-week period) upon request of a homeowner. The final report provides aircraft noise levels for each day, the percentage of east/west operations, and general information about noise measurements and airport operations.

Portable Noise Monitoring Reports and online applications for residential portable noise monitoring can be found here:

https://marylandaviation.com/application-forportable-noise-monitoring/



Quarterly Noise Report Second Quarter 2023



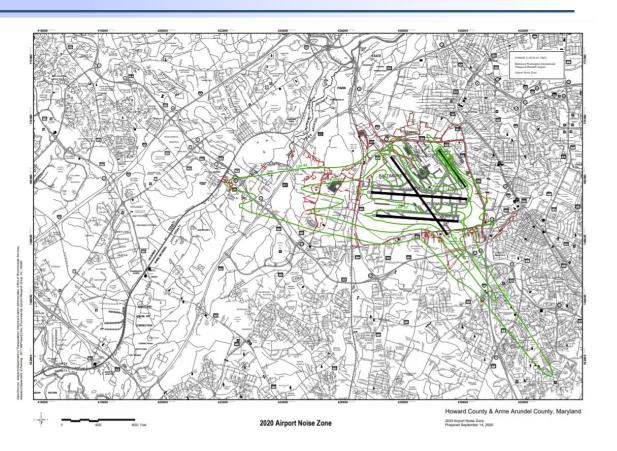
AIRPORT NOISE ZONE



Airport Noise Zone

The Maryland Environmental Noise Act of 1974 provides for the protection of citizens from the impact of transportation-related noise. The aviation portion of the Act requires the MAA to create a certified Airport Noise Zone (ANZ) to control incompatible land development around BWI Marshall Airport and a Noise Abatement Plan (NAP) to minimize the impact of aircraft noise on people living near the Airport. An ANZ and NAP were first established for BWI Marshall Airport in 1976. The latest update to the ANZ became effective on April 19, 2021.

The ANZ is a composite of three noise contours: a base year contour, a five-year forecast, and a ten-year forecast. The contours depict the Day-Night Average Sound Level (DNL) around the Airport. Both the State of Maryland and the FAA require the use of the DNL metric by all airports conducting environmental studies. The ANZ represents the largest extent of the DNL contours for all three years included in the study and is defined to provide the largest area of protection for existing or future noise exposure contours.



MAA updated the BWI Marshall and Martin State Airport Noise Zones in 2020. The current BWI 2020 ANZ is depicted above. More information is available on the Maryland Aviation Airport Noise website at www.marylandaviation.com.

Further information on the ANZ can be found here:

<u>https://marylandaviation.com/environmental/environmental-compliance-sustainability/bwi-</u> marshall-airport-noise-zone/

Quarterly Noise Report Second Quarter 2023



Outreach and Community Involvement

The MAA engages in on-going efforts to enhance the level of communication and interaction between the Airport and area residents.

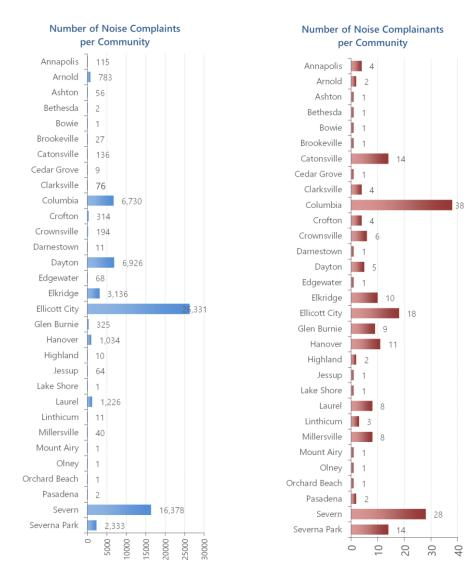
Airport Noise Complaints

The MAA maintains a 24-hour Airport Noise Hotline at (410) 859-7021. Noise complaints can also be entered online at:

https://marylandaviation.com/environmental/environ mental-compliance-sustainability/noise-complaints/

The graphs show the number of complaints and complainants per community for the quarter.

There were 66,342 complaints (202 complainants) during the Second Quarter of 2023.



66,342 Total Complaints

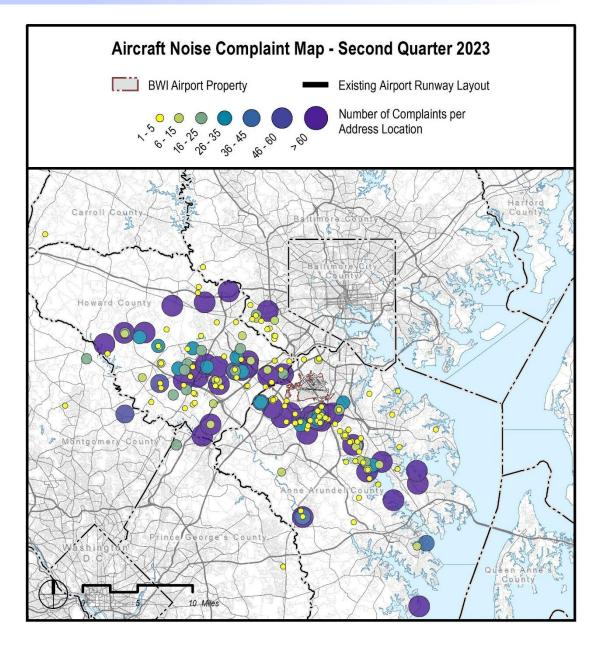
202 Total Complainants

Quarterly Noise Report Second Quarter 2023

PAGE | 14



The map to the right shows the locations and number of complaints for the Second Quarter of 2023. The size and color of each caller location denotes the number of times a complaint was submitted during the quarter. Small yellow circles depict locations with fewer complaints while large darker circles depict greater numbers of complaints.



Quarterly Noise Report Second Quarter 2023

BALTIMORE/WASHINGTON AL IN TE R N A TIO N AL AL R P O R T

5

Community Enhancement Grant Program

Maryland Senate Bill 276 established an 11 member "Citizens Committee for the Enhancement of Communities Surrounding Baltimore/Washington International Thurgood Marshall Airport."

The intent of this legislation is to provide some benefit to those citizens living in communities impacted by the daily operation of BWI Marshall by allowing them the opportunity to apply for grants for transportation-related projects such as sidewalks, speed humps, streetlights, etc. These communities must be located within the 1998 certified Airport Noise Zone or within two miles of the outermost noise contour.

For more information about the application process, or to get more involved, please see:

https://marylandaviation.com/environmental/enviro nmental-compliance-sustainability/transportationcommunity-enhancement-grants-program/

The Community Enhancement Grant Committee met via TEAMS virtual platform on June 14, 2023. The Committee has recommended that three grants be awarded in aid pursuant to Section 2-103(i)(2) of the Transportation Article of the Annotated Code of Maryland.

Example of Eligible Project



Example of Completed Project



Quarterly Noise Report Second Quarter 2023

Outreach and Community Involvement

Outreach and Community Involvement

The MAA engages in on-going efforts to enhance the level of communication and interaction between the Airport and area residents.

The MAA Community Outreach Programs encourage the exchange of information between the MAA and local community groups and residents. These programs supplement the efforts of the BWI Marshall Airport Neighbors Committee to promote the active participation of local residents in Airport issues.

Specific services or activities provided by the MAA are listed in the table to the right along with the number of events or recorded reports.

DC Metroplex BWI Community Roundtable

The DC Metroplex BWI Community Roundtable is a MAA initiative formed at the request of the Federal Aviation Administration (FAA).

More information about the Roundtable, including meeting agendas, past meeting minutes, and presentation materials, is available at: www.marylandaviation.com.

Public Education & Activities – Second Quarter of 2023	
Committee Meetings	2
Community Meetings	0
Community Noise Monitoring Reports	3
Airport Zoning Permits	66
eNews Express notifications	19

Community Roundtable Meetings – Second Quarter of 2023

- Roundtable meeting were held April 4, 2023, May 9, 2023, and June 6, 2023
 - See the MarylandAviation.com website for related meeting information <u>DC Metroplex BWI Community Roundtable – Maryland</u> <u>Aviation Administration</u>





• WebTrak

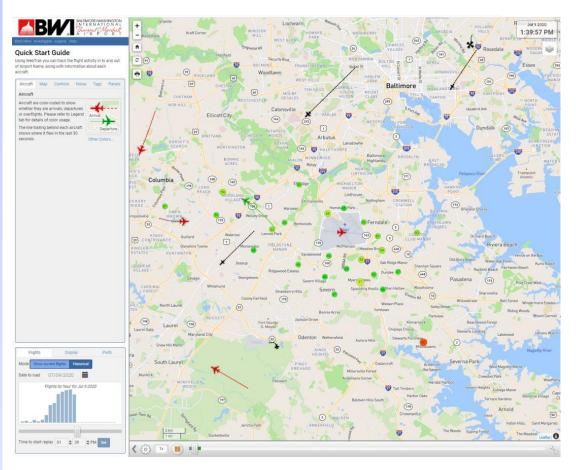
The BWI Marshall WebTrak system can be accessed from the airport website at:

https://www.bwiairport.com/flying-with-us/about-bwi/airportnoise-webtrak or the Maryland Aviation Airport Noise website at:

https://marylandaviation.com/environmental/environmentalcompliance-sustainability/on-line-noise-and-flight-tracking/

The WebTrak system provides historic and near real-time flight tracking information, as well as noise level data for users. The tool displays aircraft flights, weather information, BWI Marshall Airport noise monitor locations, and aircraft noise levels on a user-friendly map. The flight tracking system includes specific details about flights associated with BWI Marshall Airport, as well as information on air traffic transitioning through the region.

WebTrak users can research aircraft noise concerns by replaying flight tracks from specific times. The system's location tools enable users to clearly see flights relative to their location. Live data is delayed approximately 16 minutes for system data processing and aviation security requirements. Historic data can be viewed and is available for 90 days. Users may submit aircraft noise complaints to the MAA directly from the WebTrak system.





Office of Environmental Compliance and Sustainability - Noise Program P.O. Box 8766 BWI Airport, MD 21240-0766 **Noise Complaints BWI Noise Hotline:** (410) 859-7021 **Online**: https://marylandaviation.com/environmental/enviro

nmental-compliance-sustainability/noise-complaints/

